RICHLAND COUNTY PLANNING COMMISSION



May 1, 2023

Council Chambers 2020 Hampton Street Columbia, SC 29202

RICHLAND COUNTY PLANNING COMMISSION



Monday, May 1, 2023 Agenda 3:00 PM 2020 Hampton Street 2nd Floor, Council Chambers

Chairman - Christopher Yonke Vice Chairman – Beverly Frierson

Frederick Johnson, II • Gary Dennis • John Metts Charles Durant • Terrence Taylor • Chris Siercks • Bryan Grady

1. PUBLIC MEETING CALL TO ORDERChristopher Yonke, Chairman

2. PUBLIC NOTICE ANNOUNCEMENTChristopher Yonke, Chairman

- 3. ADDITIONS / DELETIONS TO THE AGENDA
- 4. APPROVAL OF MINUTES:
 - February 6, 2023
 - March 6, 2023
 - April 3, 2023
- 5. CONSENT AGENDA [ACTION]
 - a. ROAD NAMES
 - b. MAP AMENDMENTS

1. Case # 23-010 MA Sherwin Paller NC to RM-HD (.17 acres) 1159 Olympia Ave TMS# R11203-01-03 Staff Recommendation: Approval Page 1

District 10 Cheryl D English

2. Case # 23-011 MA Sherwin Paller NC to RM-HD (.16 acres) 1161 Olympia Ave TMS# R11203-01-02 Staff Recommendation: Approval

District 10 Cheryl D English

Page 9

6. CHAIRMAN'S REPORT

a. Land Development Code Rewrite Presentation - May 23, 2023

7. PLANNING DIRECTOR'S REPORT

- a. Report of Council Page 17
- 8. OTHER ITEMS FOR DISCUSSION
 - 9. ADJOURNMENT

RICHLAND COUNTY COMMUNITY PLANNING & DEVELOPMENT

2020 Hampton Street Columbia, SC 29204



Street Name Review Case Summary

PLANNING COMMISSION MEETING May 1, 2023 3:00 pm

Council District: Gretchen Barron (7)

Development: Proposed Lorick Valley

Tax Map Amendment: TMS# R12200-03-15 & 24

Applicants: Myra Grimes, Civil Engineering of Columbia

Proposed Use: Residential

Proposed Street Name (s): Lasso, Palomino, Pony, Rope, Saddle, Saddlebred, Spur and Stable.

Detail: Pursuant to SC Code 6-29-1200 (a), a local planning commission, by proper certificate, shall

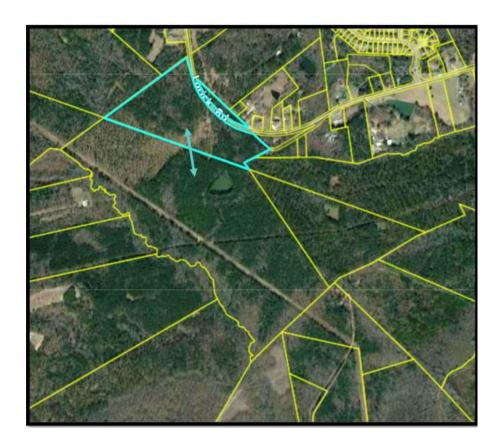
approve and authorize the name of a street or road laid out within the territory over which

the commission has jurisdiction.

Staff Reviewer: Alfreda W Tindal, E9-1-1 Addressing Coordinator, reviewed the street <u>"Core"</u> names

and has determined that the E9-1-1 Road Naming Standards have been met.

Map:





Richland County Planning & Development Services Department

Map Amendment Staff Report

PC MEETING DATE: May 1, 2023
RC PROJECT: 23-010MA
APPLICANT: Sherwin Paller
LOCATION: 1159 Olympia Ave

TAX MAP NUMBER: R11203-01-03 ACREAGE: .17 acres

EXISTING ZONING: NC PROPOSED ZONING: RM-HD

PC SIGN POSTING: April 14, 2023

Staff Recommendation

Approval

Background

Zoning History

The original zoning as adopted September 7, 1977 was Residential Multifamily High Density (RM-HD) District. The subject property was rezoned to Neighborhood Commercial District under case number 09-12MA.

Zoning District Summary

The RM-HD District is established to provide for high-density residential development in Richland County, allowing compact development consisting of the full spectrum of residential unit types where adequate public facilities are available. This district is intended to allow a mix of residential unit types to provide a balance of housing opportunities while maintaining neighborhood compatibility. This district may serve as a transitional district between lower density residential and low intensity commercial uses.

No minimum lot area requirement except as determined by DHEC. Maximum density standard: no more than sixteen (16) units per acre.

Based upon a gross density calculation, the maximum number of units for this site is approximately: 2 dwelling units.

Direction	Existing Zoning	Use
North:	RM-2	Multi-family Student housing (City of Columbia)
South:	RM-HD	Residence
East:	NC	Undeveloped
West:	RM-HD	Residence

Discussion

Parcel/Area Characteristics

The subject parcel is straddled by two roads located north and south of the parcel. It is internal to the existing Olympia neighborhood. The site is located at the intersection Bluff Road and Olympia Ave. The surrounding area is characterized by residential uses and zoning. North of the site is a student housing development. South and west of the subject parcel are residences. East of the site is undeveloped. The majority of Olympia Ave is zoned RM-HD.

Public Services

The subject parcel is within the boundaries of Richland School District One. Olympia Learning Center School is located 350 feet south of the subject parcel on Olympia Ave. Water and sewer is provided by the City of Columbia. There is a fire hydrant located west of the site along Olympia Ave. The Olympia fire station (station number 2) is located at 1015 Ferguson Street, approximately .12 miles north of the subject parcel.

Being within a service area is not a guarantee that services are available to the parcel.

Plans & Policies

The 2015 Richland County Comprehensive Plan, "PUTTING THE PIECES IN PLACE", designates this area as Mixed Residential (High Density).

Land Use and Design

Areas include much of the urban and suburban developed areas in the County as well as edge areas adjacent to other jurisdictions in the County. These are densely developed urban and suburban areas, or opportunities for dense suburban development. Mixed residential areas include the full range of uses supportive of neighborhood, community, and regional commercial and employment needs. Residential single-family, multi-family, office and institutional, general and neighborhood commercial, and recreational uses are appropriate for this area. Some light industrial uses are also found today in these areas, but additional industrial development with significant community impacts (i.e., noise, exhaust, odor, heavy truck traffic) is discouraged, unless the area is identified specifically for these uses. Schools, churches, parks, and other institutional uses help support the full service nature of Mixed Residential areas.

Desired Development Pattern

Developments should reinforce the guiding principle of making neighborhoods and communities in Richland County more livable. Mixed Residential areas should provide a mix of housing opportunities within individual developments, preferably organized around a neighborhood center or public space. To the extent possible, commercial and office development should be located in Activity Centers and in Mixed Use Corridors. High density residential uses should be located proximate to or incorporated within Activity Centers, increasing existing and future opportunities for transit service to these locations. Grid and modified grid development patterns are preferred over curvilinear and cul-de-sac designs to support connectivity.

Traffic Characteristics

The 2022 SCDOT traffic count (Station #657) located south of the subject parcel on Olympia Ave. identifies 15,300 Average Daily Trips (ADT). Olympia Ave. is classified as a three lane divided principal arterial, maintained by SCDOT with a design capacity of 16,800 ADTs. This portion of Olympia Ave. is currently operating at Level of Service (LOS) "D".

The ADTs are the total volume of traffic passing a point on a roadway during a 24-hour period. ADT data is collected by SCDOT.

There are no planned or programmed improvements for this road section through SCDOT or the County Penny Sales Tax program.

Conclusion

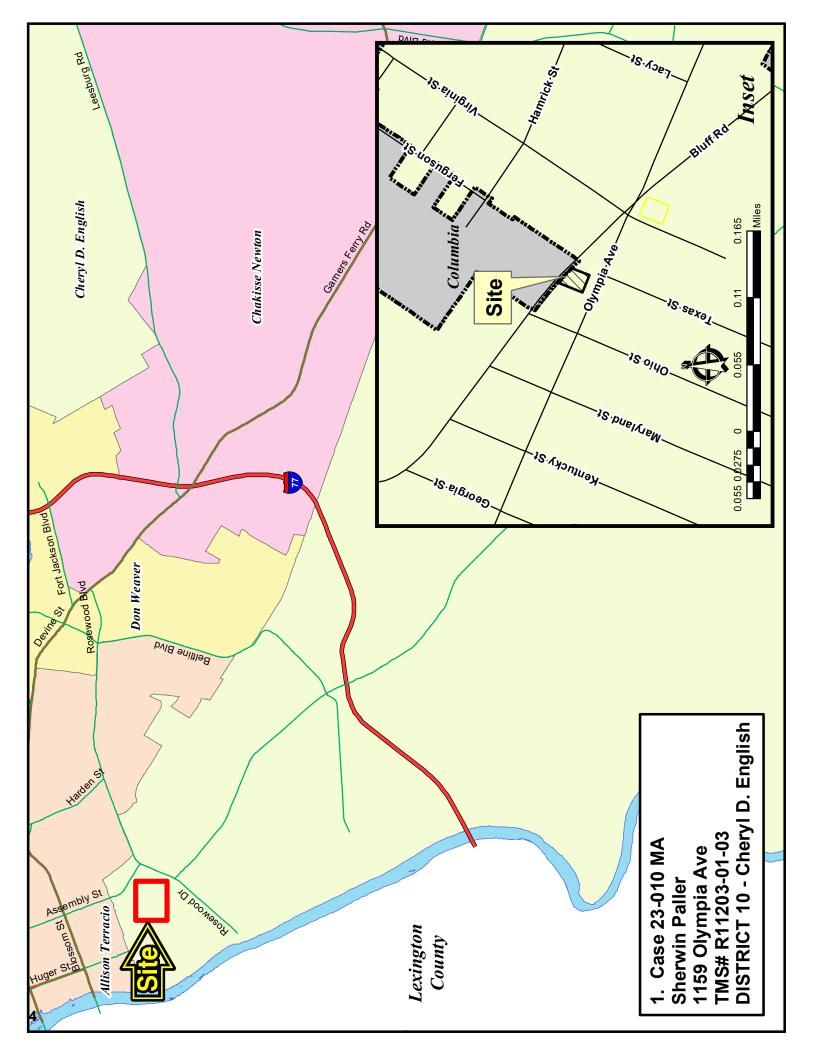
Staff recommends **Approval** of this map amendment, as the proposed rezoning would be consistent with the objectives outlined in the Comprehensive Plan for the Mixed Residential (High Density) future land use designation.

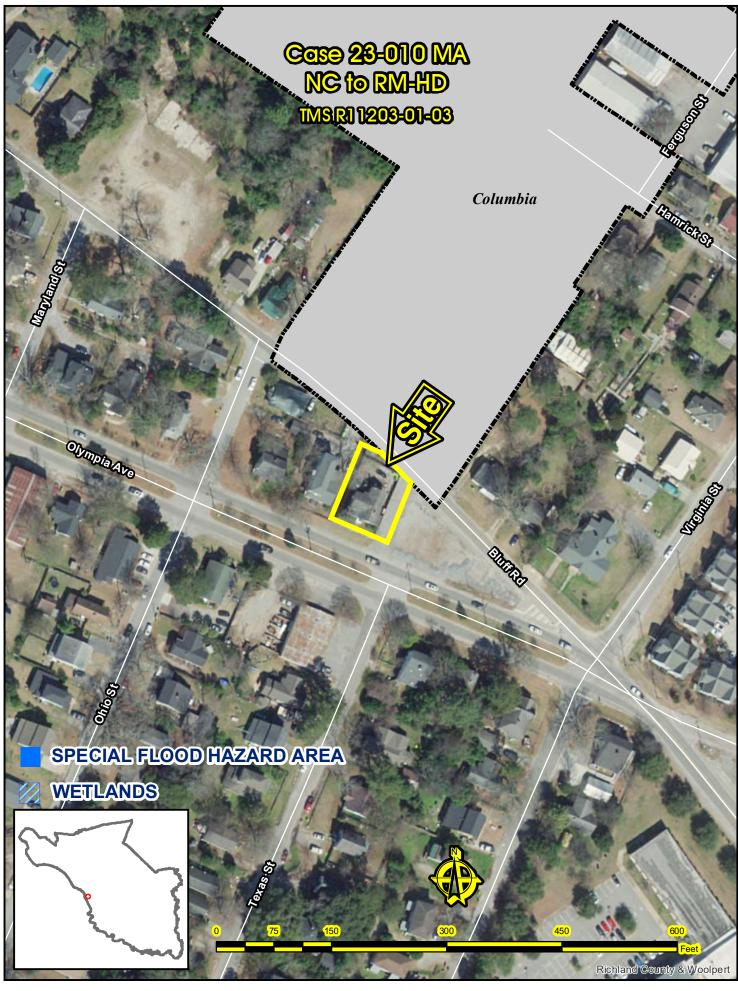
The Plan recommends multi-family uses for this area.

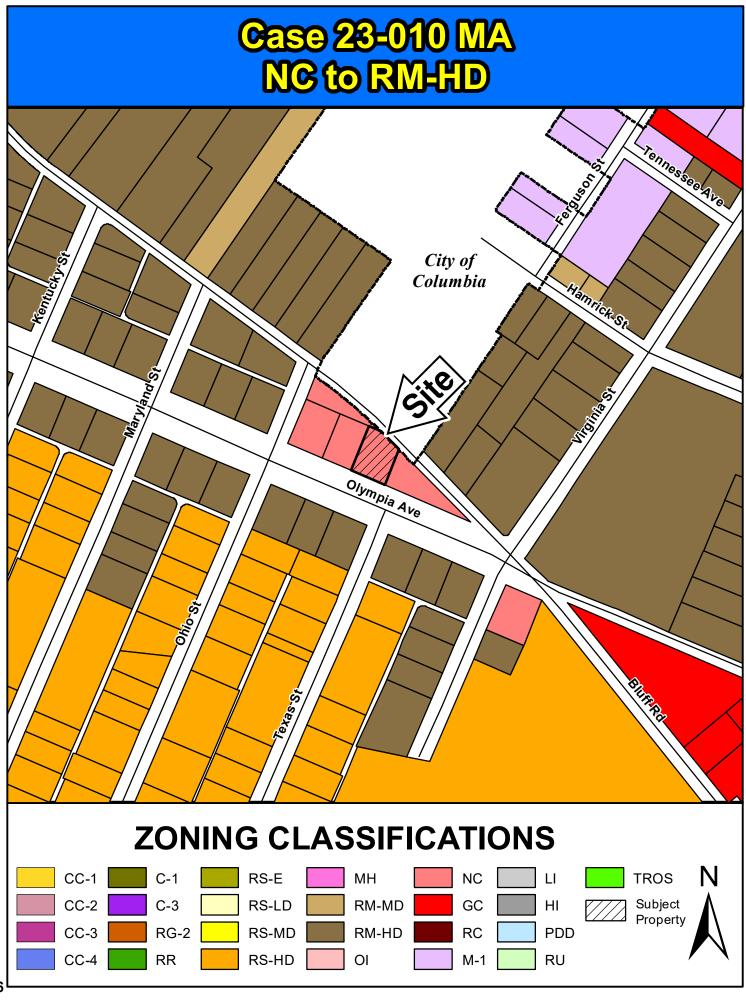
For these reasons, staff recommends **Approval** of the map amendment.

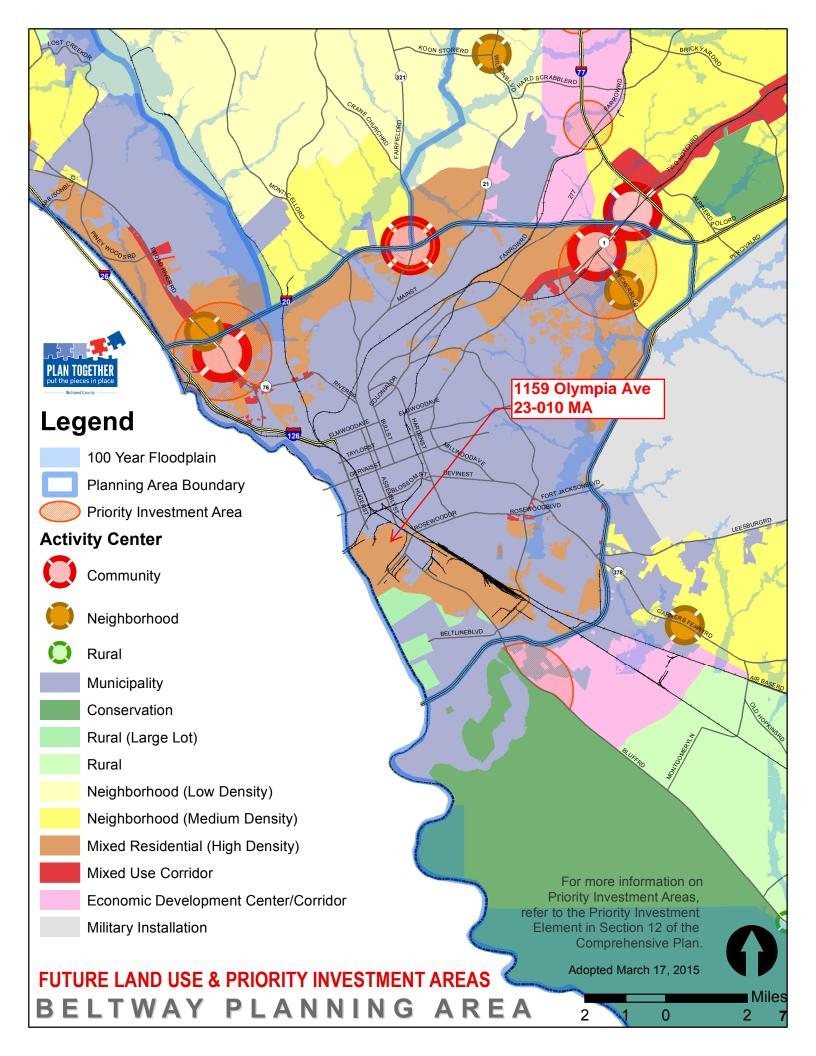
Zoning Public Hearing Date

May 23, 2023.











Richland County Planning & Development Services Department

Map Amendment Staff Report

PC MEETING DATE: May 1, 2023
RC PROJECT: 23-011MA
APPLICANT: Sherwin Paller
LOCATION: 1161 Olympia Ave

TAX MAP NUMBER: R11203-01-02
ACREAGE: .16 acres
EXISTING ZONING: NC

EXISTING ZONING: NC
PROPOSED ZONING: RM-HD

PC SIGN POSTING: April 14, 2023

Staff Recommendation

Approval

Background

Zoning History

The original zoning as adopted September 7, 1977 was Residential Multifamily High Density (RM-HD) District . The subject property was rezoned to Neighborhood Commercial District under case number 09-12MA.

Zoning District Summary

The RM-HD District is established to provide for high-density residential development in Richland County, allowing compact development consisting of the full spectrum of residential unit types where adequate public facilities are available. This district is intended to allow a mix of residential unit types to provide a balance of housing opportunities while maintaining neighborhood compatibility. This district may serve as a transitional district between lower density residential and low intensity commercial uses.

No minimum lot area requirement except as determined by DHEC. Maximum density standard: no more than sixteen (16) units per acre.

Based upon a gross density calculation, the maximum number of units for this site is approximately: 2 dwelling units.

Direction	Existing Zoning	Use
North:	RG-2 / RM-HD	University Housing / Residence
South:	RM-HD	Residence
East:	RM-HD	Residence
West:	NC	Residence

Discussion

Parcel/Area Characteristics

The subject parcel is located on a triangularly shaped parcel straddled by two roads located north and south of the parcel. It is internal to the existing Olympia neighborhood. The site is located at the intersection Bluff Road and Olympia Ave. The surrounding area is characterized by residential uses and zoning. North of the site is a student housing development. South, west and east of the subject parcel are residences. The majority of Olympia Ave is zoned RM-HD.

Public Services

The subject parcel is within the boundaries of Richland School District One. Olympia Learning Center School is located 350 feet south of the subject parcel on Olympia Ave. Water and sewer is provided by the City of Columbia. There is a fire hydrant located west of the site along Olympia Ave. The Olympia fire station (station number 2) is located at 1015 Ferguson Street, approximately .12 miles north of the subject parcel.

Being within a service area is not a guarantee that services are available to the parcel.

Plans & Policies

The 2015 Richland County Comprehensive Plan, "PUTTING THE PIECES IN PLACE", designates this area as Mixed Residential (High Density).

Land Use and Design

Areas include much of the urban and suburban developed areas in the County as well as edge areas adjacent to other jurisdictions in the County. These are densely developed urban and suburban areas, or opportunities for dense suburban development. Mixed residential areas include the full range of uses supportive of neighborhood, community, and regional commercial and employment needs. Residential single-family, multi-family, office and institutional, general and neighborhood commercial, and recreational uses are appropriate for this area. Some light industrial uses are also found today in these areas, but additional industrial development with significant community impacts (i.e., noise, exhaust, odor, heavy truck traffic) is discouraged, unless the area is identified specifically for these uses. Schools, churches, parks, and other institutional uses help support the full service nature of Mixed Residential areas.

Desired Development Pattern

Developments should reinforce the guiding principle of making neighborhoods and communities in Richland County more livable. Mixed Residential areas should provide a mix of housing opportunities within individual developments, preferably organized around a neighborhood center or public space. To the extent possible, commercial and office development should be located in Activity Centers and in Mixed Use Corridors. High density residential uses should be located proximate to or incorporated within Activity Centers, increasing existing and future opportunities for transit service to these locations. Grid and modified grid development patterns are preferred over curvilinear and cul-de-sac designs to support connectivity.

Traffic Characteristics

The 2022 SCDOT traffic count (Station #657) located south of the subject parcel on Olympia Ave. identifies 15,300 Average Daily Trips (ADT). Olympia Ave. is classified as a three lane divided principal arterial, maintained by SCDOT with a design capacity of 16,800 ADTs. This portion of Olympia Ave. is currently operating at Level of Service (LOS) "D".

The ADTs are the total volume of traffic passing a point on a roadway during a 24-hour period. ADT data is collected by SCDOT.

There are no planned or programmed improvements for this road section through SCDOT or the County Penny Sales Tax program.

Conclusion

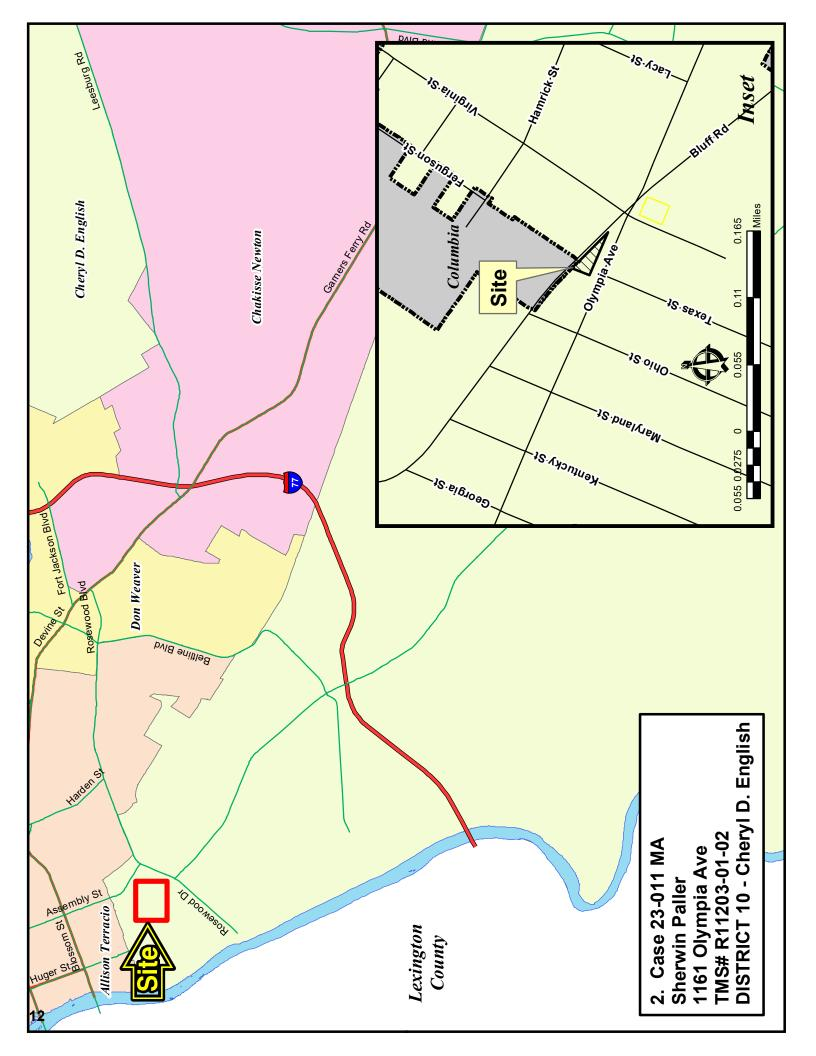
Staff recommends **Approval** of this map amendment, as the proposed rezoning would be consistent with the objectives outlined in the Comprehensive Plan for the Mixed Residential (High Density) future land use designation.

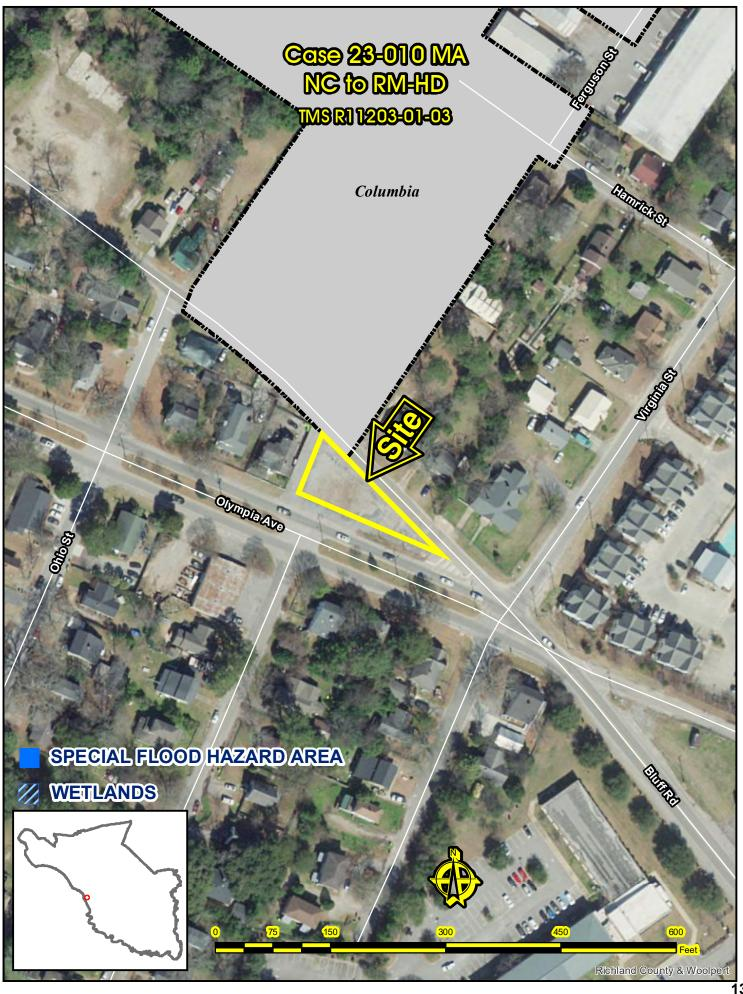
The Plan recommends multi-family uses for this area.

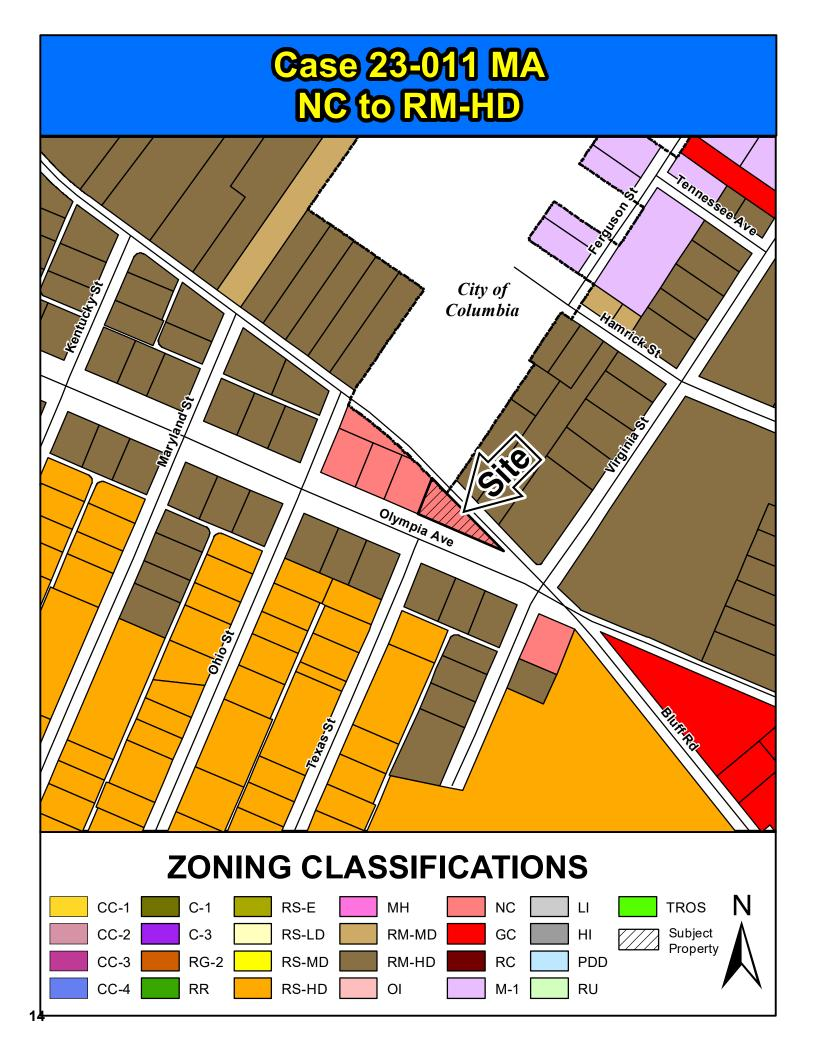
For these reasons, staff recommends **Approval** of the map amendment.

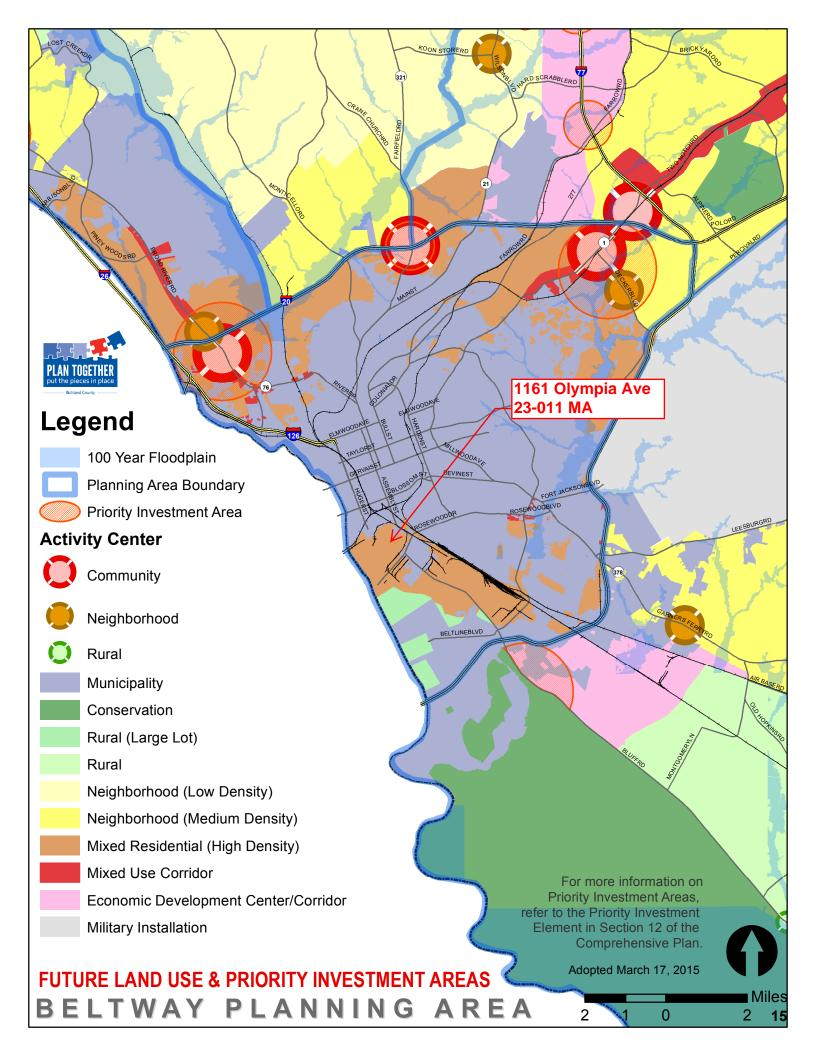
Zoning Public Hearing Date

May 23, 2023.









RICHLAND COUNTY COUNCIL ZONING PUBLIC HEARING



Tuesday, 28 March 2023 Agenda 7:00 PM

1. STAFF:

- 3. ADDITIONS / DELETIONS TO THE AGENDA
- 4. ADOPTION OF THE AGENDA
- 5. OPEN PUBLIC HEARING
 - a. MAP AMENDMENTS [ACTION]

1. Case # 22-034 MA

Larry D. Rumph

OI to RC (2 acres) 8442 Old Percival Road

TMS# R22602-02-02

Planning Commission: Disapproval (8-0) Staff Recommendation: Disapproval

Council unanimously disapproved the rezoning request.

2. Case # 22-036 MA

Anthony & Danyelle Timmons

RM-MD to RC (3.00 acres)

8350 Old Percival Road

TMS# R19814-03-01

Planning Commission: Approval (5-3) Staff Recommendation: Disapproval

Council unanimously disapproved the rezoning request.

3. Case # 22-037 MA

Kevin Steelman

RU to RS-E (90.79 acres)

1000 Kelly Mill

TMS# R23300-02-02

Planning Commission: Approval (7-1)

Staff Recommendation: Disapproval

Council unanimously deferred the rezoning request.

4. Case # 22-040 MA

Mark Meadows

RU to GC (1.00 acres)

311 Killian Road

TMS# R14781-04-10

Planning Commission: Approval (8-0) Staff Recommendation: Approval

Starr Recommendation. Approvar

Council unanimously approveded the rezoning request.

District 10

District 10

Cheryl D. English

Cheryl D. English

District 2 Derrek Pugh

Gretchen Barron

District 7

5. Case # 23-001 MA

Heather Bounds

M-1 to RS-HD (77.78 acres)

N/S Hard Scrabble Road

R17301-02-01

Planning Commission: Approval (8-0) Staff Recommendation: Approval

Council unanimously approved the rezoning request.

6. Case # 23-002 MA

James Stembridge

PDD to RS-LD (4.01 acres) 110 Jacobs Mill Pond Road TMS# R25810-03-08

Planning Commission: Approval (8-0) Staff Recommendation: Approval

Council unanimously approved the rezoning request.

7. Case # 23-003 MA

Wesley Slice

RU to GC (4 acres)

1000 W Shady Grove Road

TMS# R02600-06-16

Planning Commission: Approval (8-0) Staff Recommendation: Approval

Council unanimously approved the rezoning request.

8. Case # 23-004 MA

Carlos Hart

RS-MD to GC (0.31 acres)

7011 Frost Ave TMS# R07614-01-10

Planning Commission: Approval (8-0)

Staff Recommendation: Denial

Council unanimously approved the rezoning request.

9. Case # 23-006 MA

Ross P. McClary

PDD to RU (3.00 acres)

11447 & 11451 Garners Ferry Rd

TMS# R35200-09-10 and 38

Planning Commission: Approval (8-0) Staff Recommendation: Approval

Council unanimously approved the rezoning request.

10. Case # 23-007 MA

Cory Swindler

LI to RM-MD

W/S Farrow Road

TMS# R17600-01-12

Planning Commission: Approval (8-0) Staff Recommendation: Approval

Council unanimously approved the rezoning request.

District 7

Gretchen Barron

District 9
Jesica Mackey

District 1

Jason Branham

District 4

Paul Livingston

District 11

District 2

Derrek Pugh

Chakisse Newton

b. TEXT AMENDMENT [ACTION]

1. Amending The 2015 Richland County Comprehensive Plan – Putting The Pieces In Place", By Incorporating And Adopting The "Lower Richland Tourism Plan" Into The Plan. Council unanimously approved the text amendment.

To view the plan document:

https://www.richlandcountysc.gov/Portals/0/Departments/Conservation/Commission/Docs/RCC1601 Final%20Report 2018 06 15.pdf

To view the video: https://youtu.be/L8mKJYTmJ3I

6. ADJOURNMENT 7:29 pm